<u>37-39 HILL ROAD, WENTWORTH POINT</u> <u>S96 - STAGE 1 DEVELOPMENT APPLICATION</u> <u>CIVIL WORKS PACKAGE</u>

DRAWING LIST


DAC1001	COVER SHEET AND LOCALITY PLAN
DAC1005	GENERAL ARRANGEMENT PLAN
DAC1007	TYPICAL CROSS SECTIONS SHEET 1
DAC1008	TYPICAL CROSS SECTIONS SHEET 2
DAC1011	SITEWORKS AND STORMWATER DRAINAGE PLAN SHEET 1
DAC1012	SITEWORKS AND STORMWATER DRAINAGE PLAN SHEET 2
DAC1013	SITEWORKS AND STORMWATER DRAINAGE PLAN SHEET 3
DAC1014	SITEWORKS AND STORMWATER DRAINAGE PLAN SHEET 4
DAC1071	VEHICLE TURNING PATH PLAN SHEET 1
DAC1072	VEHICLE TURNING PATH PLAN SHEET 2
DAC1073	VEHICLE TURNING PATH PLAN SHEET 3
DAC1074	VEHICLE TURNING PATH PLAN SHEET 4
DAC1075	VEHICLE TURNING PATH PLAN SHEET 5

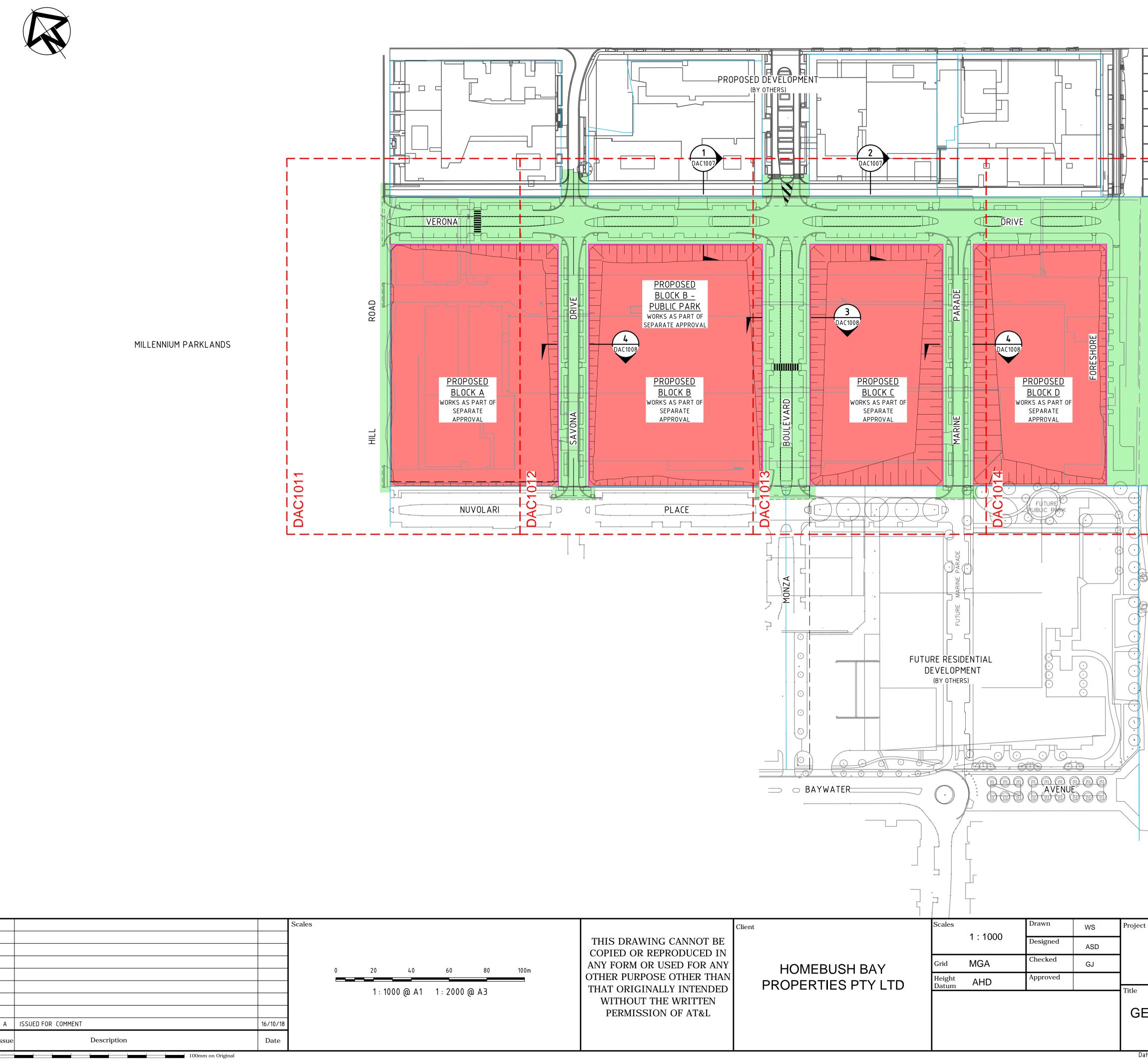
			Scales
А	ISSUED FOR COMMENT	16/10/18	
Issue	Description	Date	
	100mm on Original	•	



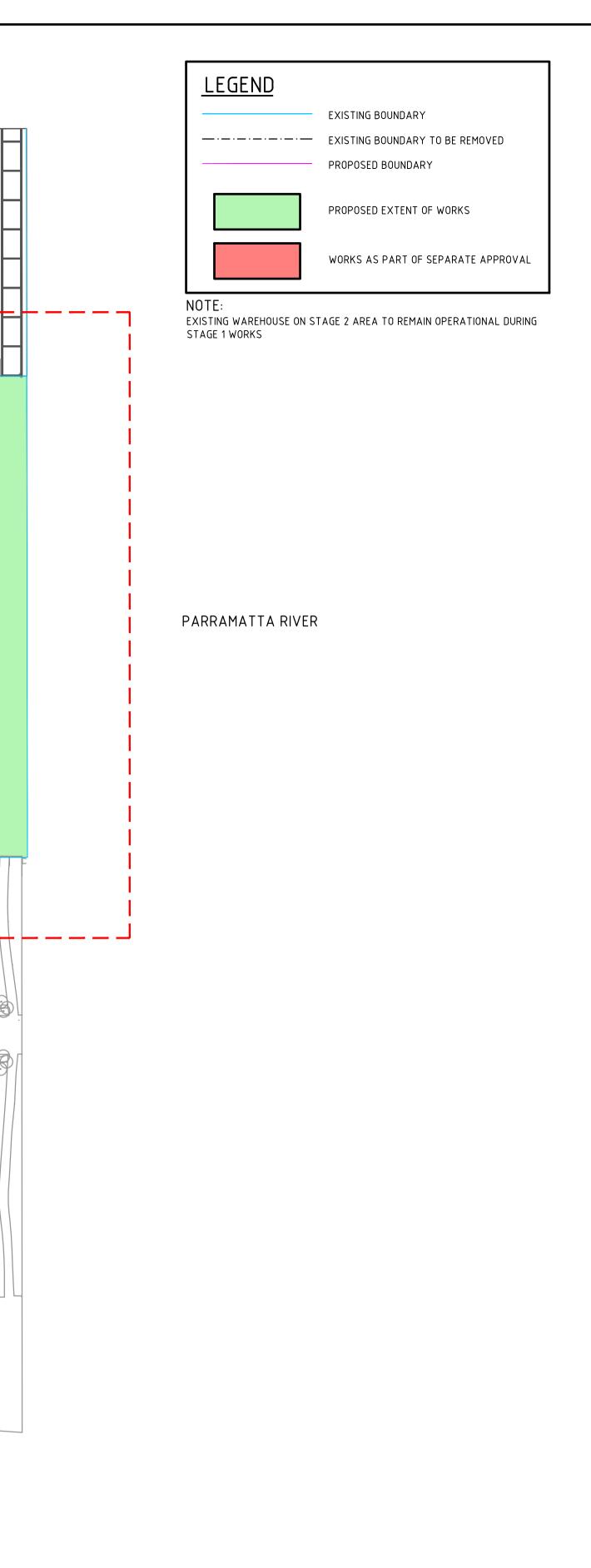
	Client	Scales	Drawn	WS	Project
THIS DRAWING CANNOT BE COPIED OR REPRODUCED IN	HOMEBUSH BAY PROPERTIES PTY LTD	NTS	Designed	ASD	1
ANY FORM OR USED FOR ANY		Grid MGA	Checked	GJ	1
OTHER PURPOSE OTHER THAN THAT ORIGINALLY INTENDED		Height Datum AHD	Approved		T ''
WITHOUT THE WRITTEN PERMISSION OF AT&L					T itle





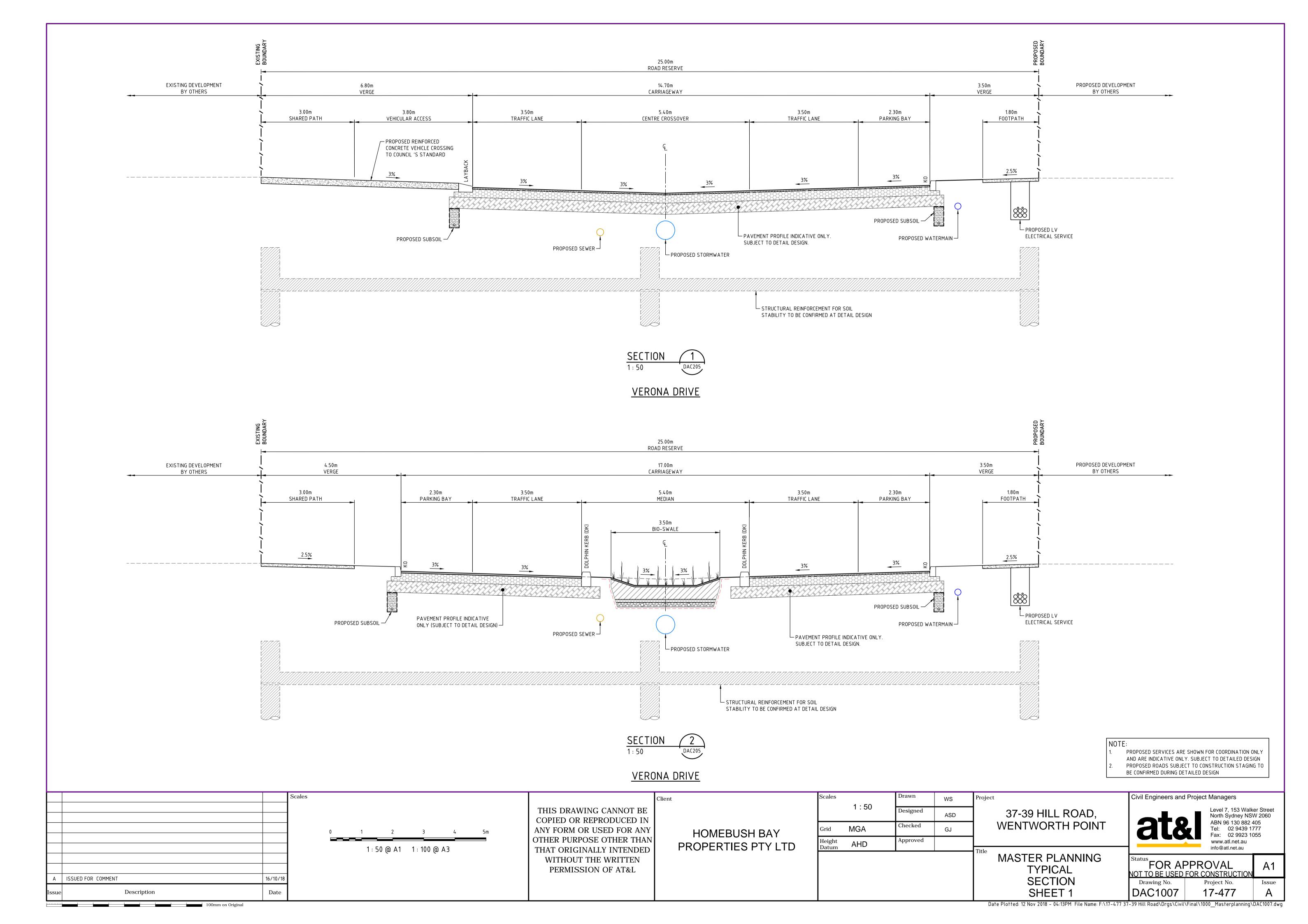


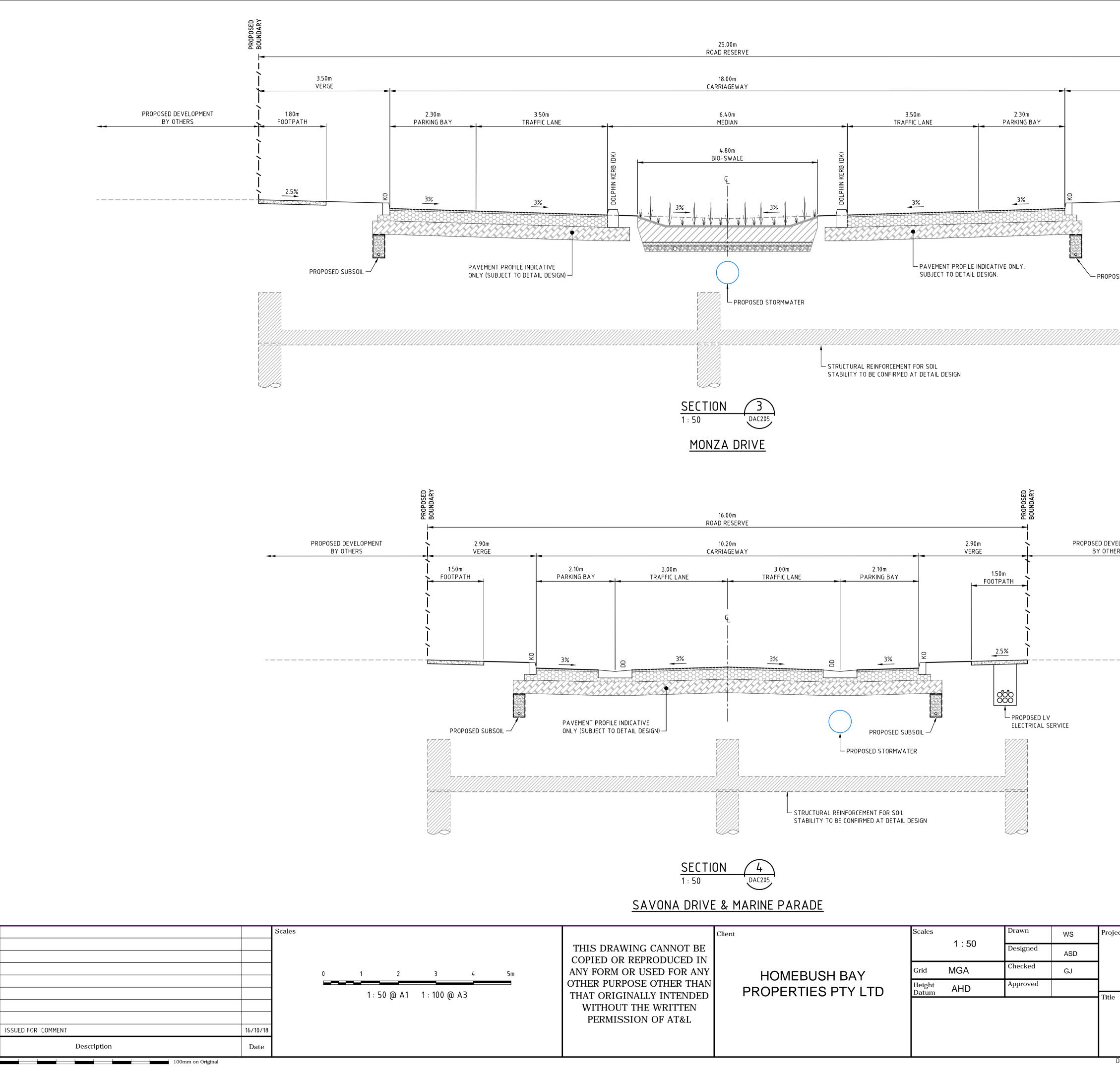
			Scales						
					0.0		<u> </u>		40.0
				0	20	40	60	80	100m
					1 : 1000 @ A1 1 : 2000 @ A3				
					1 . 100		1 · 2000 (w 712	
А	ISSUED FOR COMMENT	16/10/18							
Issue	Description	Date							

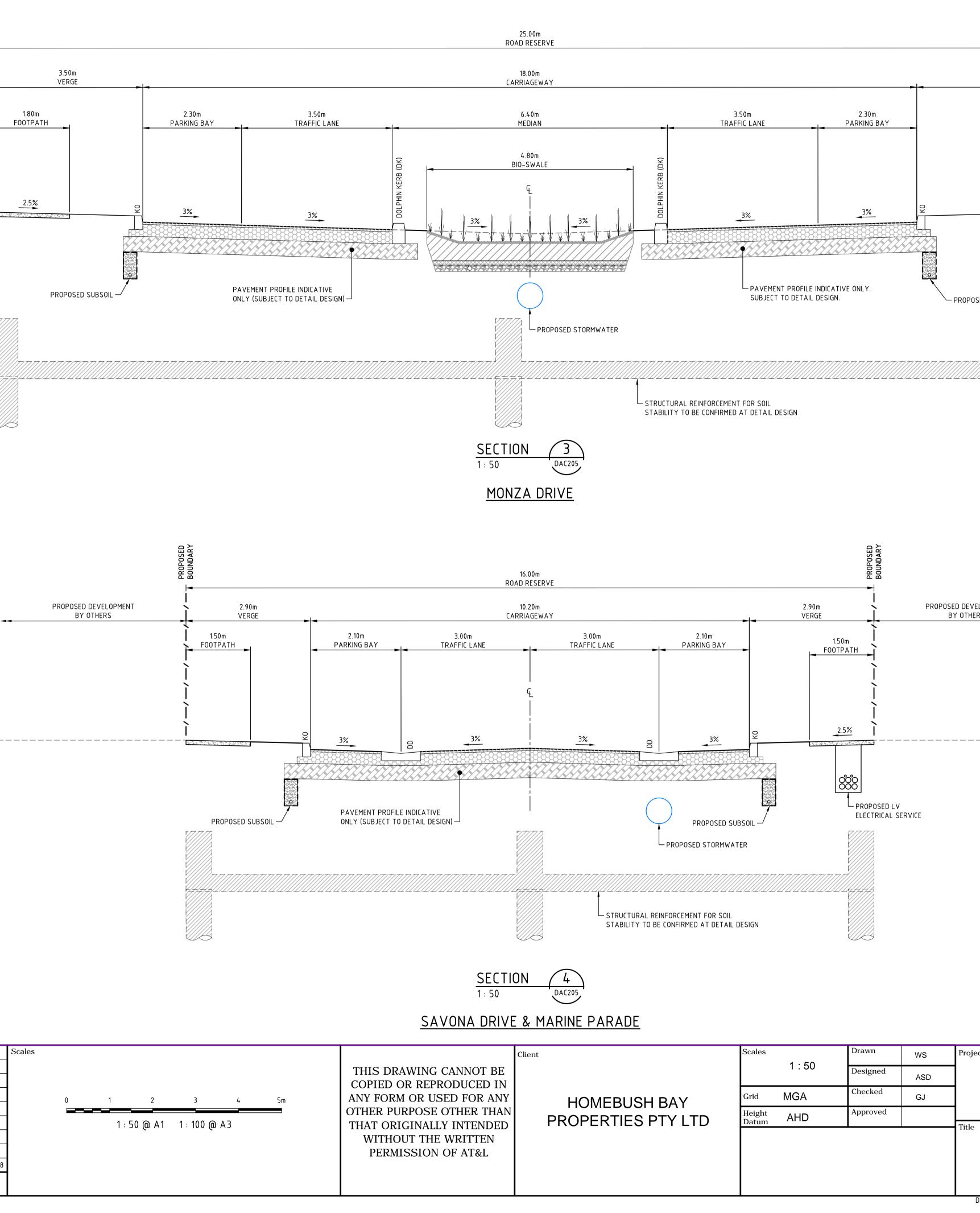


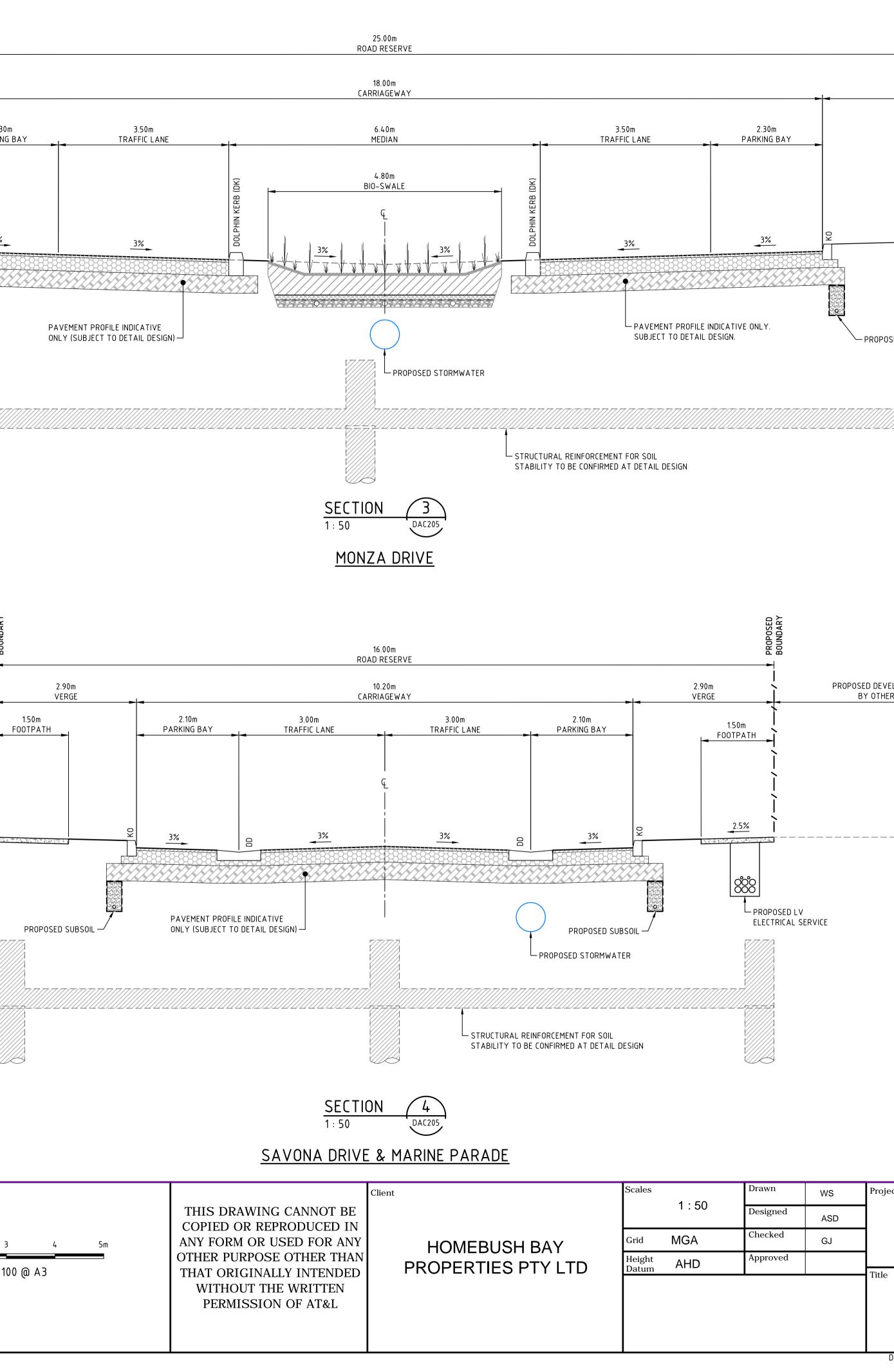
ject	Civil Engineers and Project Managers				
37-39 HILL ROAD, WENTWORTH POINT	ata	Level 7, 153 Walk North Sydney NSV ABN 96 130 882 4 Tel: 02 9439 17 Fax: 02 9923 10 www.atl.net.au info@atl.net.au	N 2060 105 777		
MASTER PLANNING GENERAL ARRANGEMENT		PROVAL FOR CONSTRUCTION	A1		
PLAN	Drawing No.	Project No.	Issue		
	DAC1005	17-477	А		

Date Plotted: 12 Nov 2018 - 04:13PM File Name: F:\17-477 37-39 Hill Road\Drgs\Civil\Final\1000_Masterplanning\DAC1005.dwg



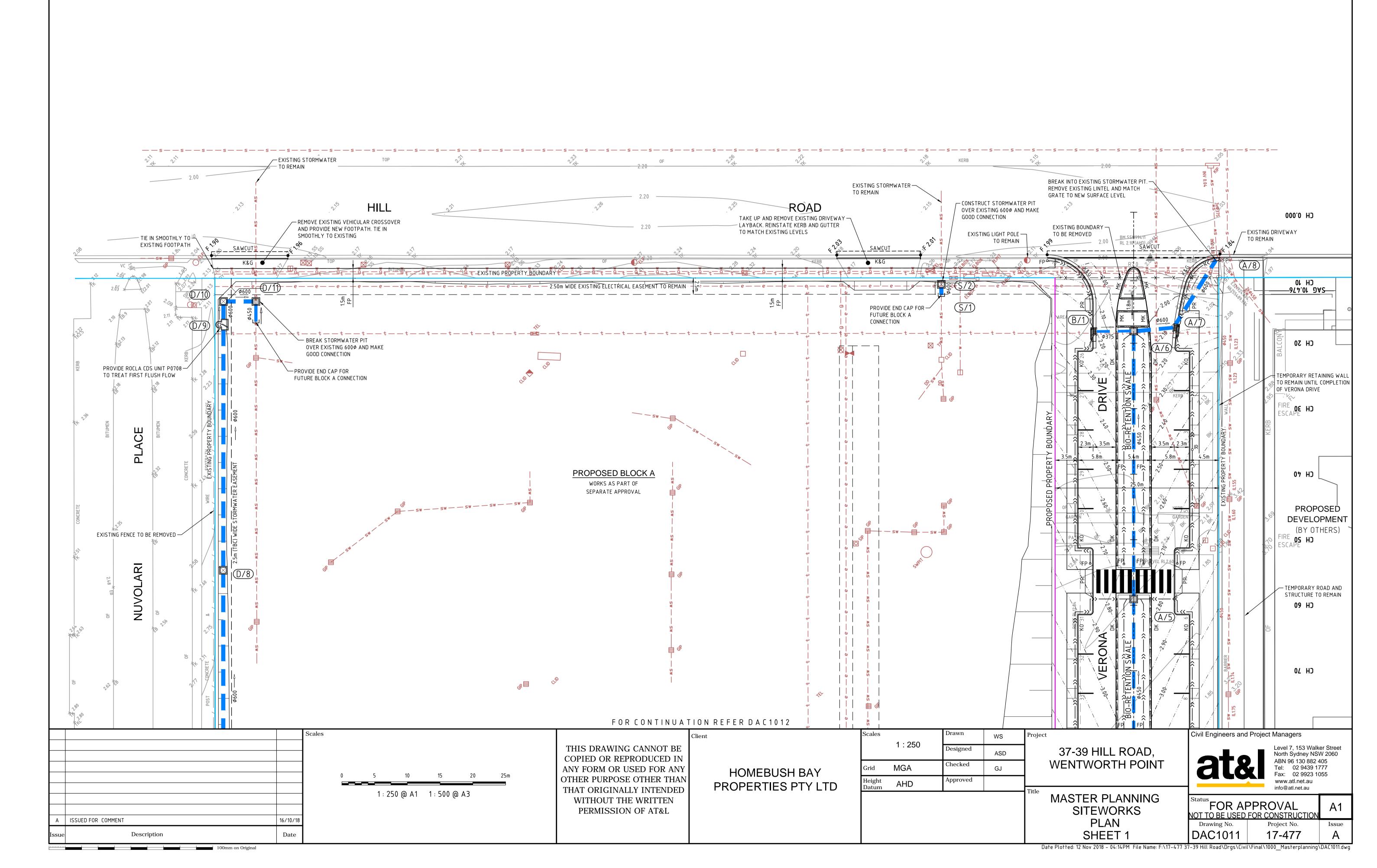




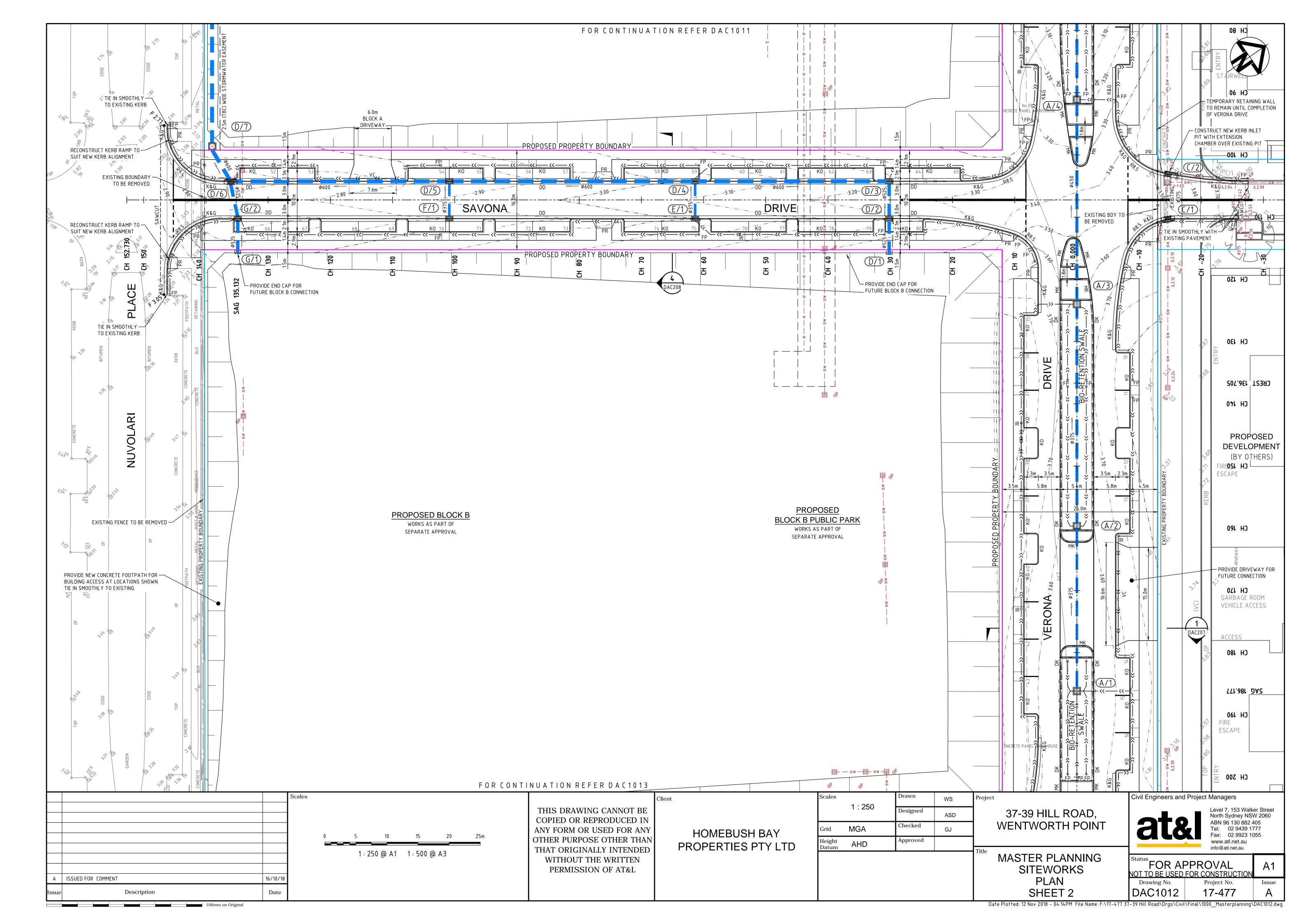


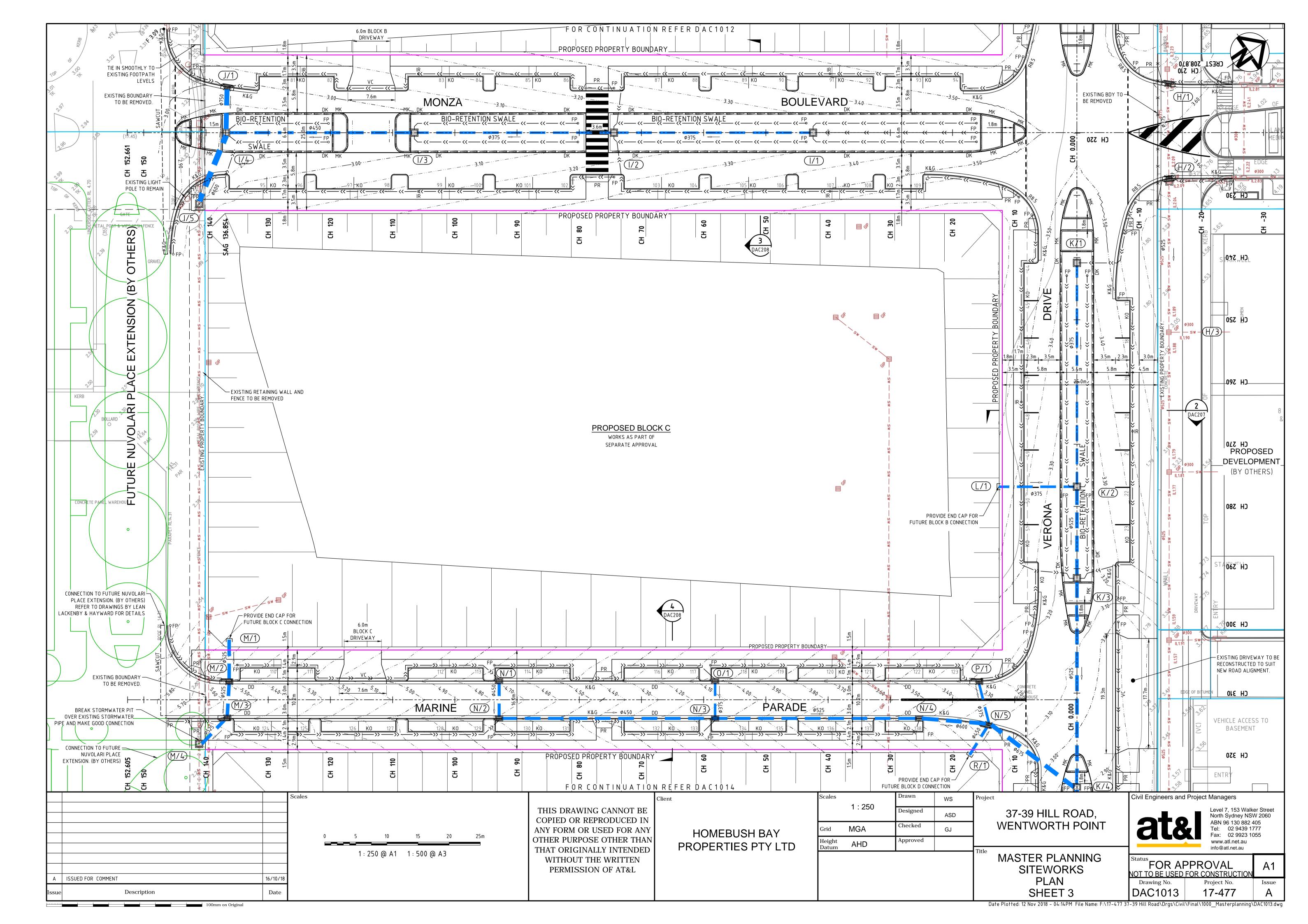
			Scales						
				0	1	2	3	4	5m
					1 : 5	0 @ A1	1:100@	A3	
А	ISSUED FOR COMMENT	16/10/18							
Issue	Description	Date							

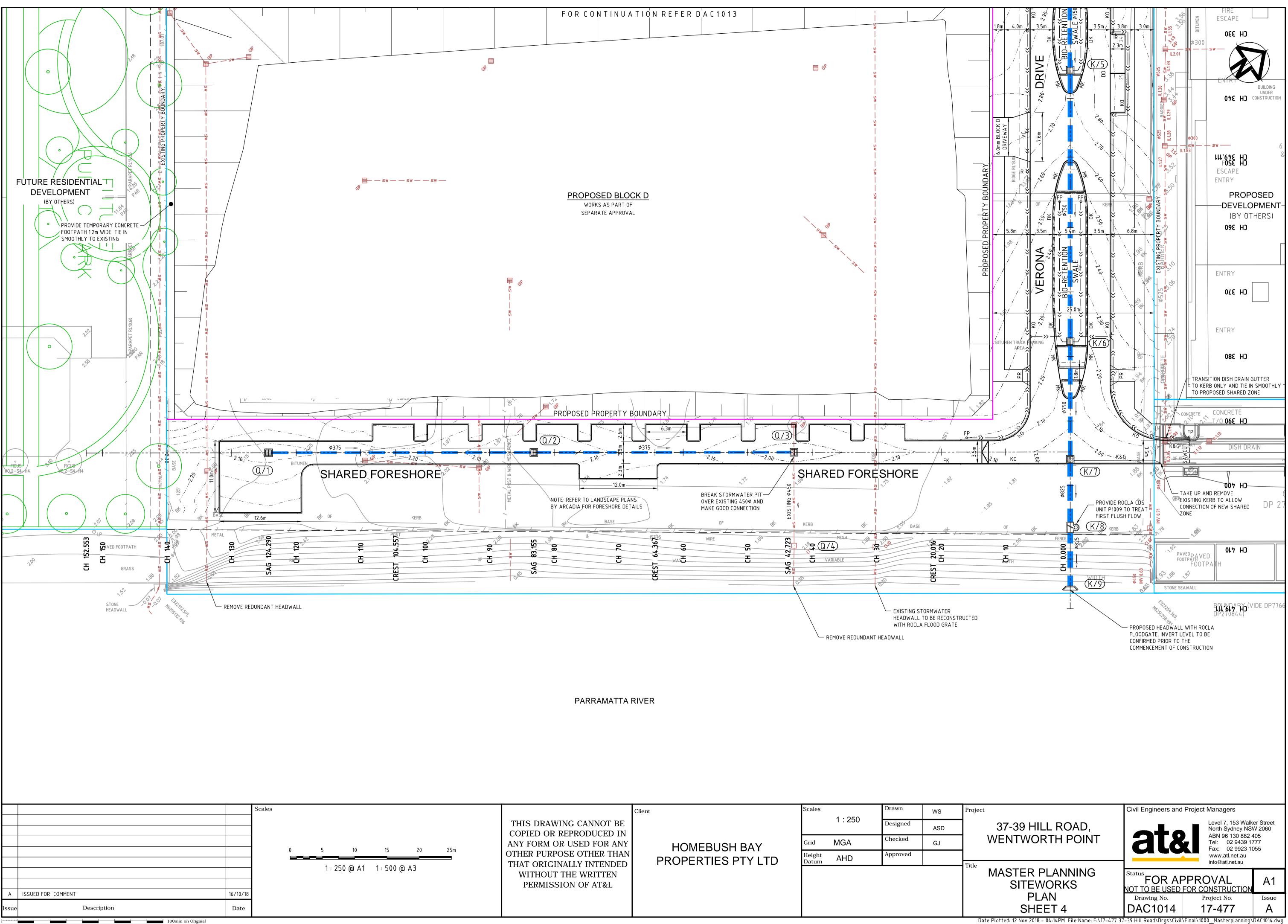
PROPOSED BOUNDARY						
3.50m VERGE						
1.80m PROPO	SED DEVE BY OTHE	ELOPMENT RS	.	-		
2.5%				_		
PROPOSED LV ELECTRICAL SERVICE						
VELOPMENT HERS						
	NOTE 1. 2.	PROPOSED S AND ARE IND	DICATIVE ONI ROADS SUBJ	LY. SUBJEC ECT TO COM	OR COORDINATION T TO DETAILED D NSTRUCTION STAC ESIGN	ESIGN
ject		Civil Engi	neers and	Project I	Managers	
37-39 HILL ROAD, WENTWORTH POINT		a	t8	ĸ	Level 7, 153 Wal North Sydney NS ABN 96 130 882 Tel: 02 9439 Fax: 02 9923 www.atl.net.au info@atl.net.au	SW 2060 405 1777
MASTER PLANNING TYPICAL SECTION		NOT TO E Drawin	g No.	PPRC FOR CO Pr	OVAL NSTRUCTION oject No.	Issue
SHEET 2 Date Plotted: 12 Nov 2018 - 04:14PM File Name: F:\^	7-477 37				7-477	





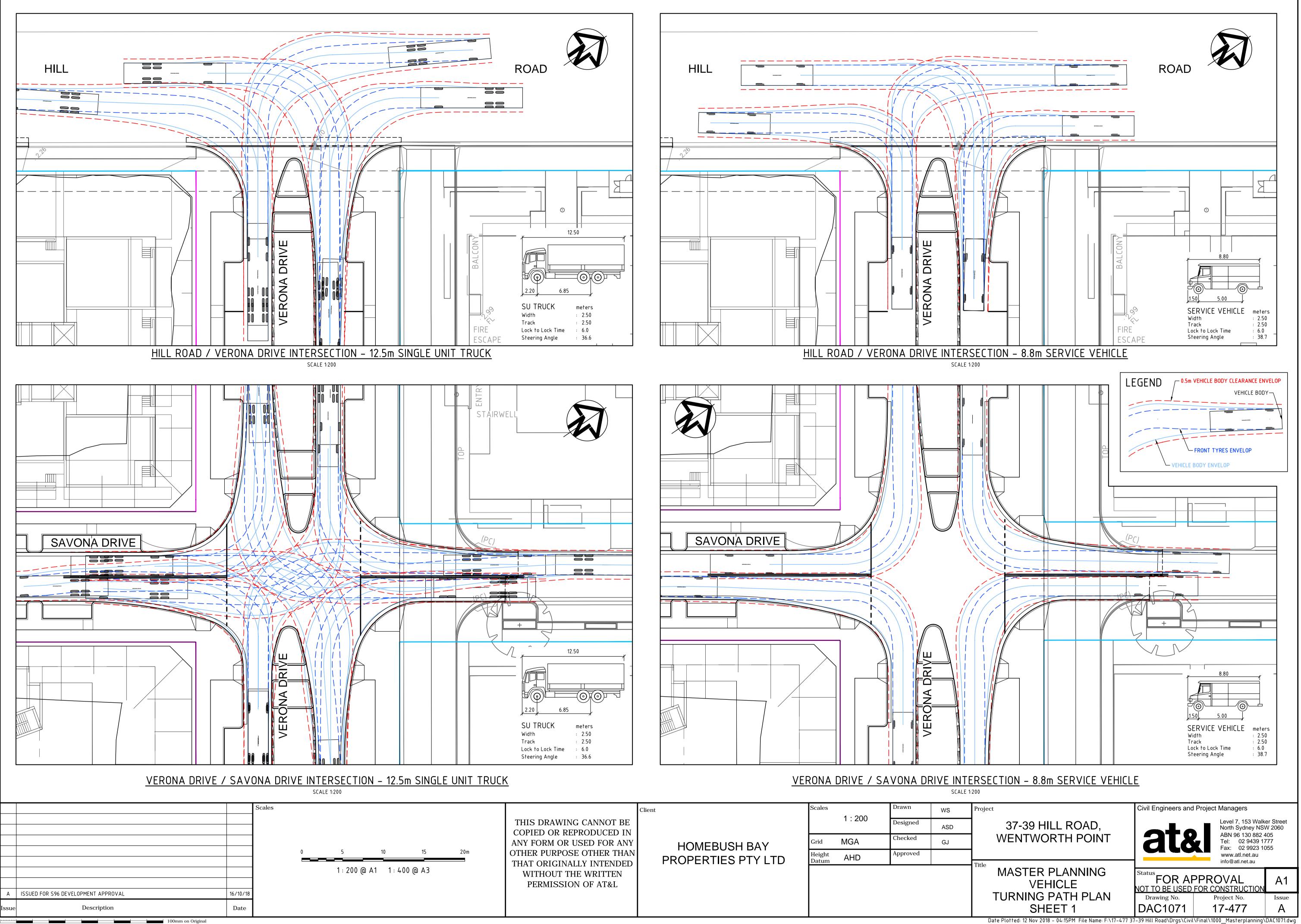




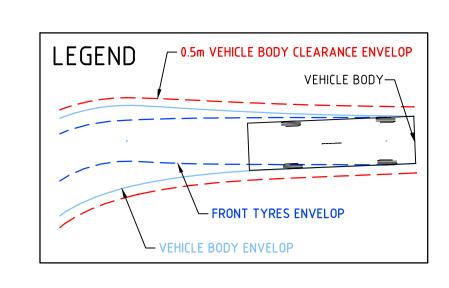


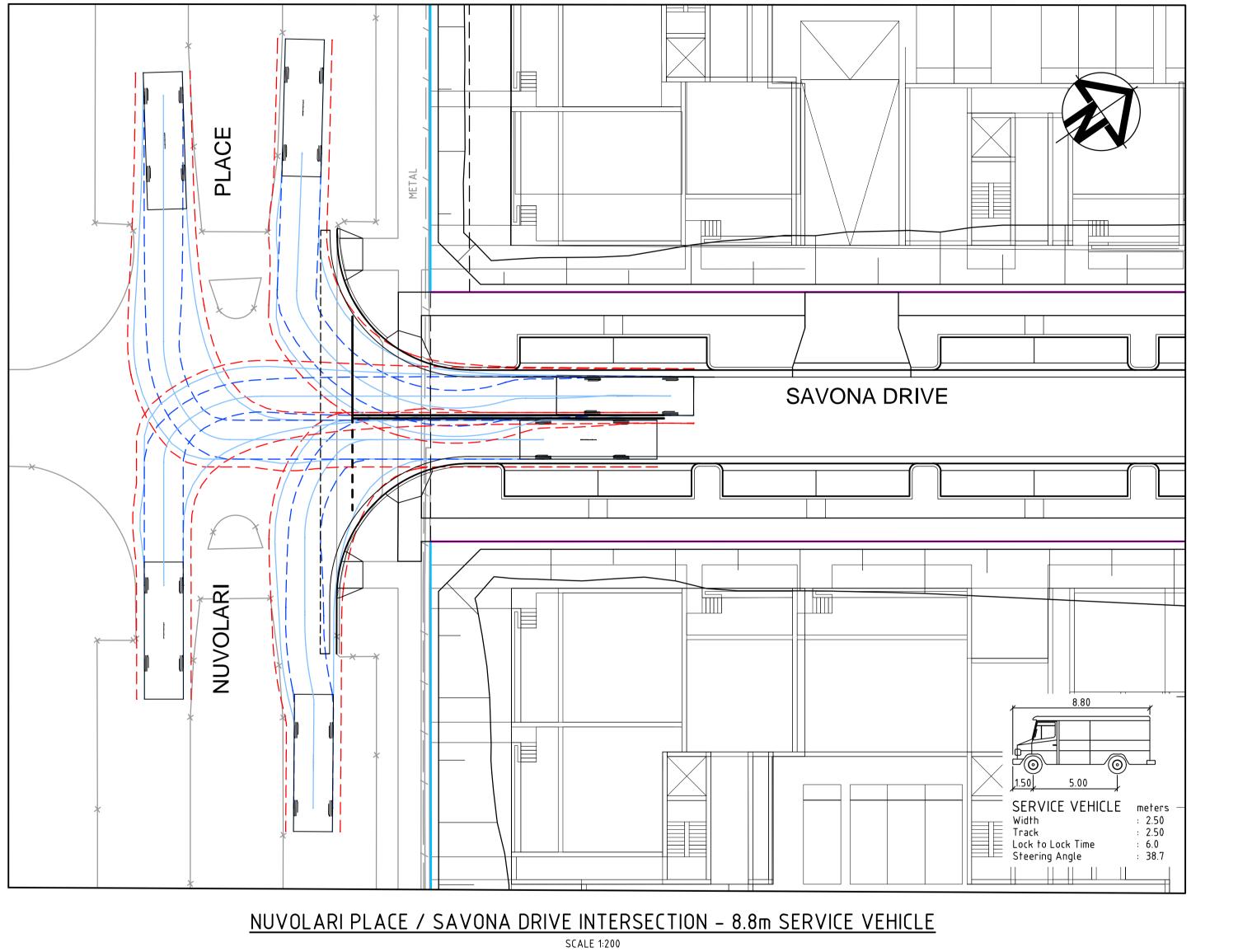
	Client	Scales		Drawn	WS	Project
THIS DRAWING CANNOT BE COPIED OR REPRODUCED IN	HOMEBUSH BAY PROPERTIES PTY LTD	1:	250	Designed	ASD	1
ANY FORM OR USED FOR ANY		Grid MG	βA	Checked	GJ	
OTHER PURPOSE OTHER THAN THAT ORIGINALLY INTENDED		Height Datum AF	ID	Approved		
WITHOUT THE WRITTEN PERMISSION OF AT&L						Title

Date Plotted: 12 Nov 2018 – 04:14PM File Name: F:\17-477 37-39 Hill Road\Drgs\Civil\Final\1000_Masterplanning\DAC1014.dwg



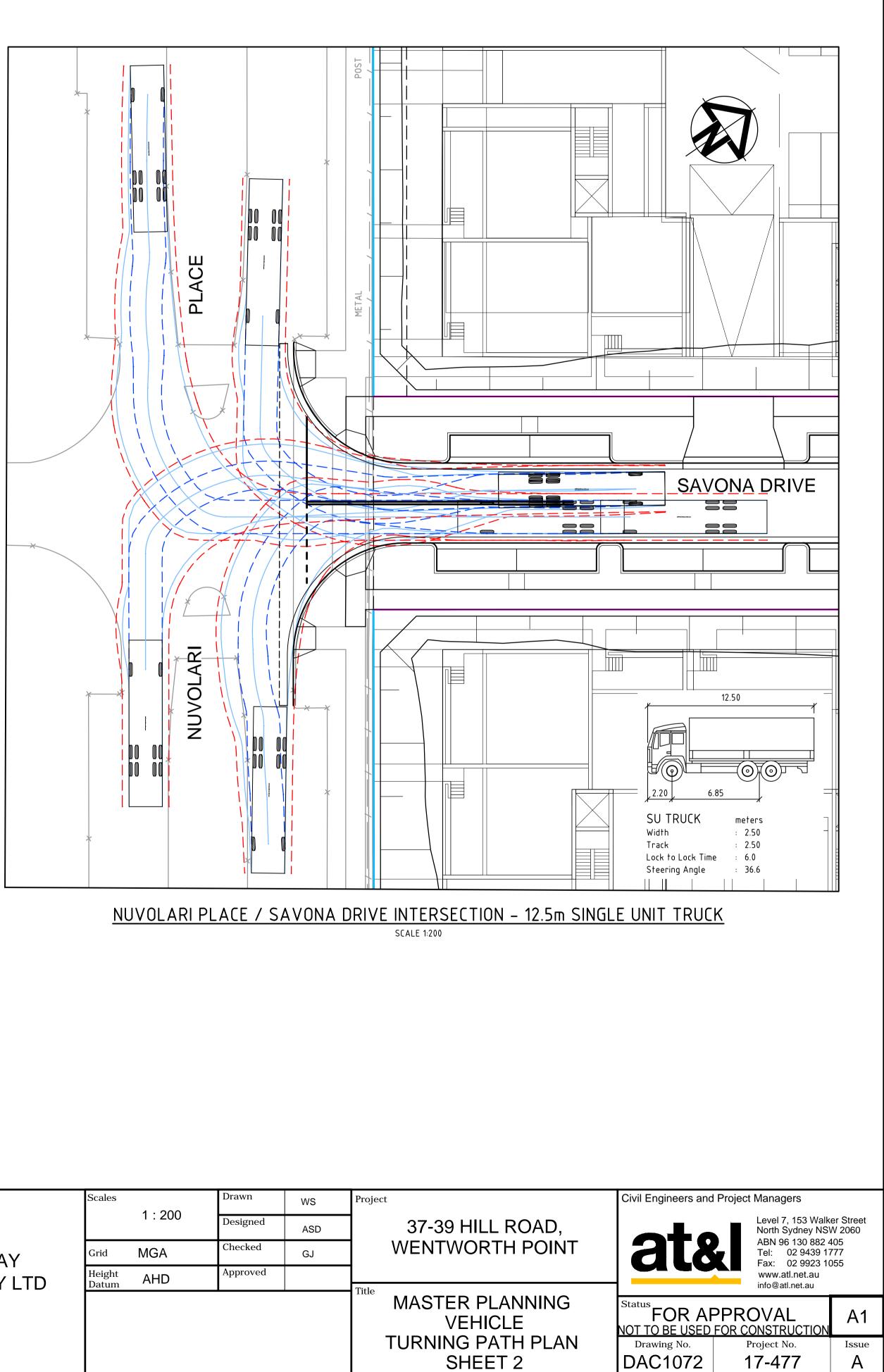
Date Plotted: 12 Nov 2018 – 04:15PM File Name: F:\17-477 37-39 Hill Road\Drgs\Civil\Final\1000_Masterplanning\DAC1071.dwg





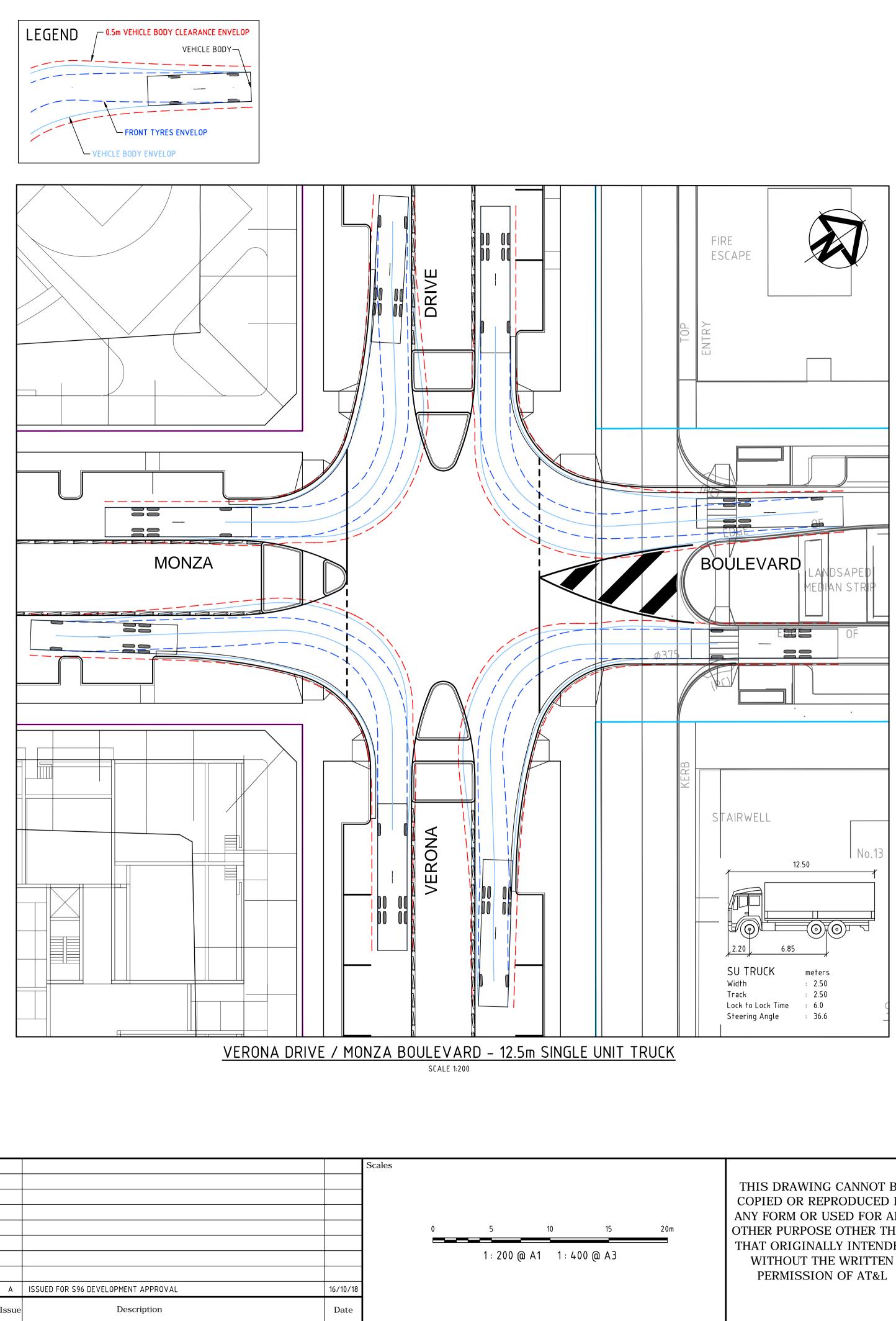
			Scales					
				0	5	10	15	20m
					1:200 (ิ A1 1:40	0 @ A 3	
А	ISSUED FOR S96 DEVELOPMENT APPROVAL	16/10/18						
Issue	Description	Date						

100mm on Original

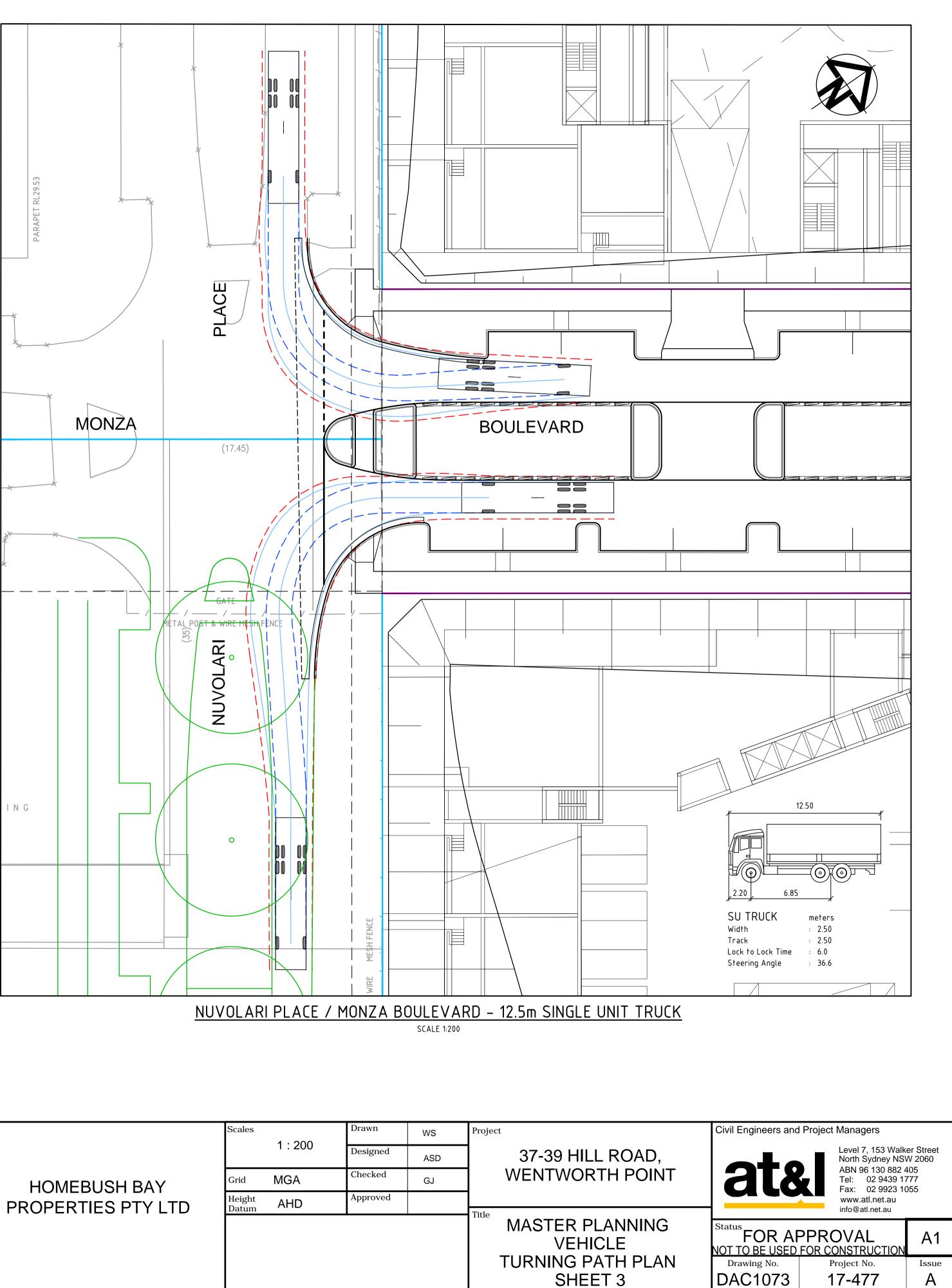


		Client	Scales	Drawn	WS	Project
	THIS DRAWING CANNOT BE COPIED OR REPRODUCED IN		1 : 200	Designed	ASD	1
	ANY FORM OR USED FOR ANY		Grid MGA	Checked	GJ	1
1	OTHER PURPOSE OTHER THA THAT ORIGINALLY INTENDE		Height Datum AHD	Approved		
	WITHOUT THE WRITTEN PERMISSION OF AT&L					Title

Date Plotted: 12 Nov 2018 – 04:15PM File Name: F:\17-477 37-39 Hill Road\Drgs\Civil\Final\1000_Masterplanning\DAC1072.dwg

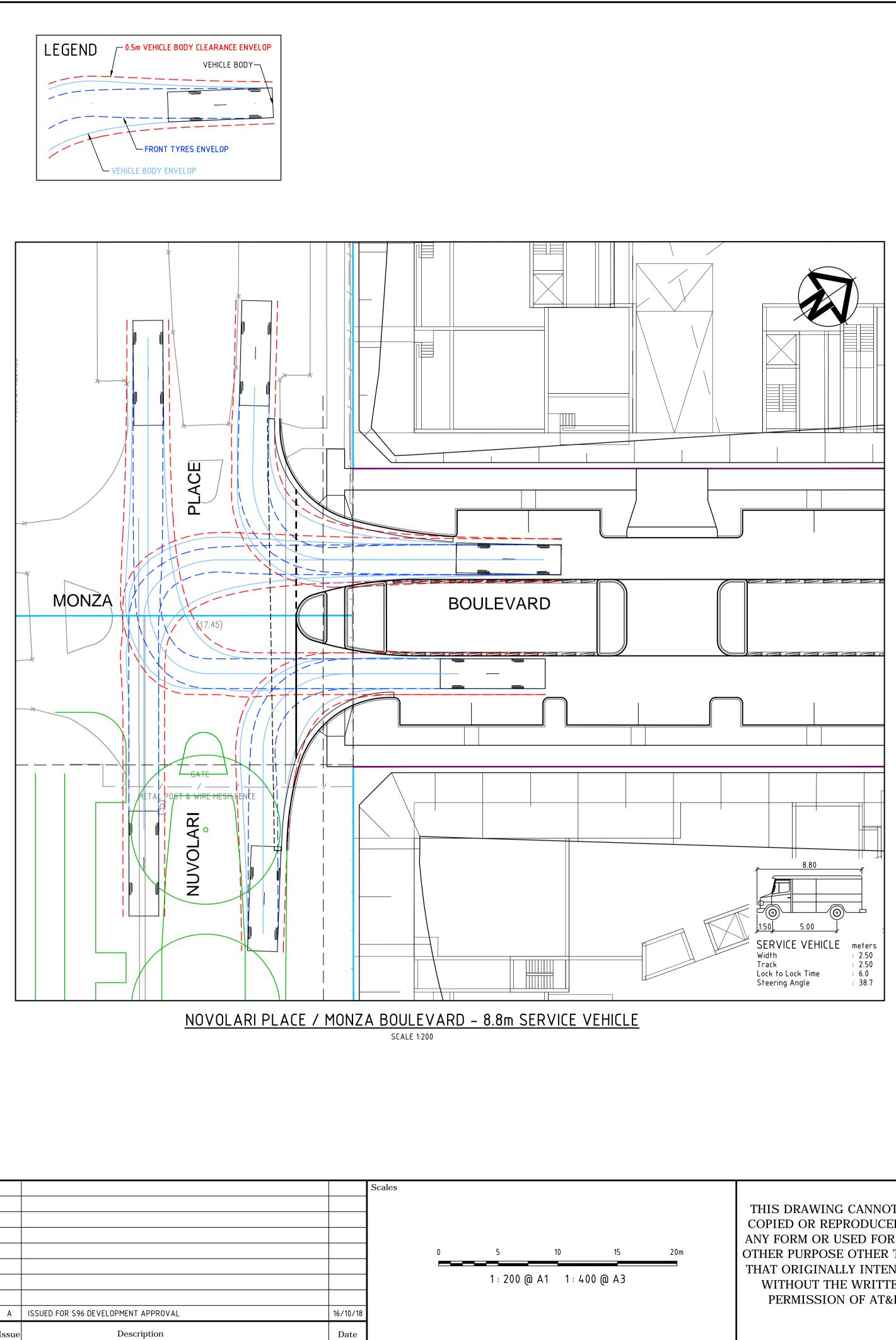


100mm on Original

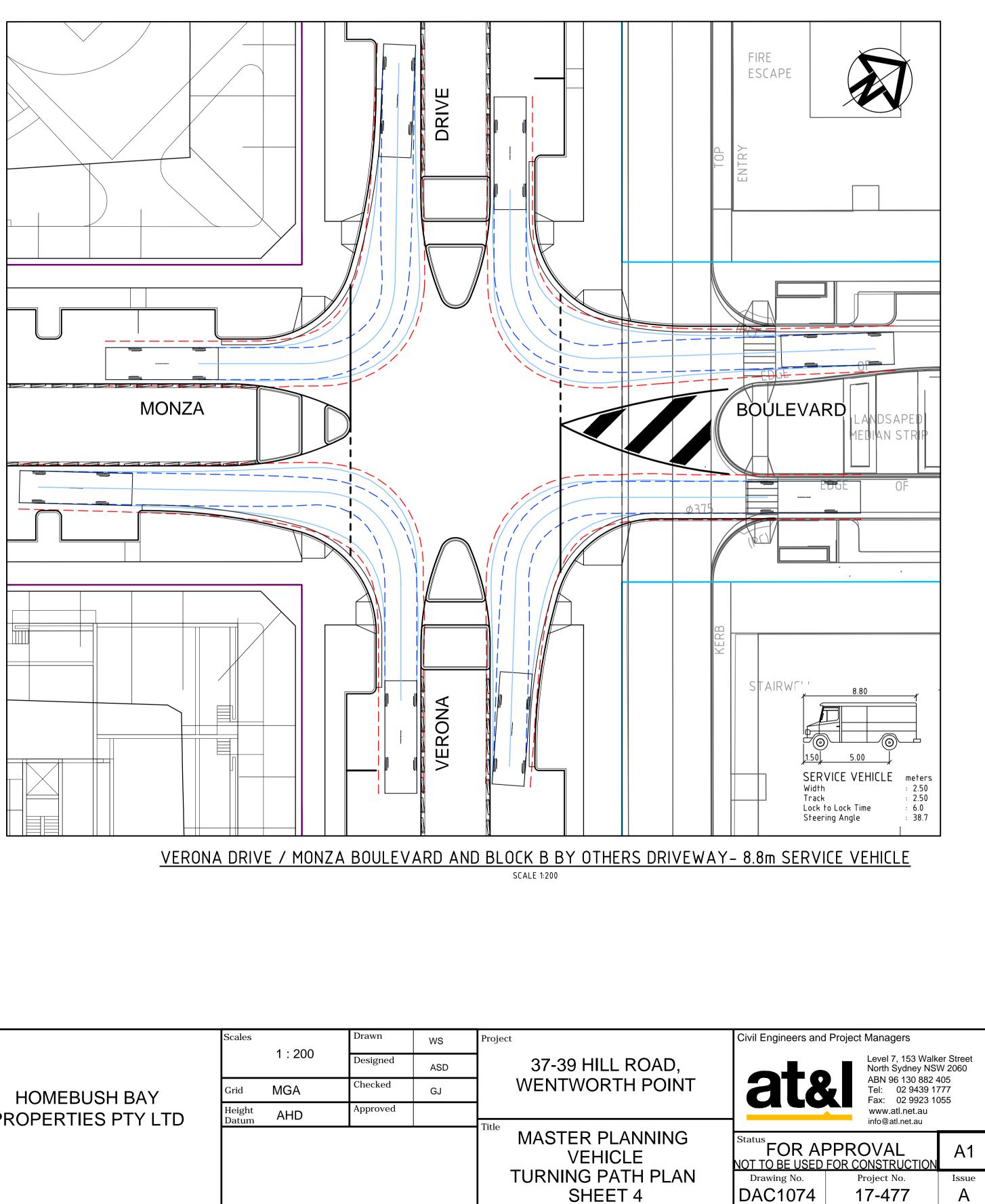


		Client	Scales	4 000	Drawn	WS	Project
	THIS DRAWING CANNOT BE	OR REPRODUCED IN M OR USED FOR ANY URPOSE OTHER THAN		1 : 200	Designed	ASD	
	ANY FORM OR USED FOR ANY		Grid	MGA	Checked	GJ	
	I OTHER PURPOSE OTHER THAN I		Height Datum	AHD	Approved		77:41
						Title	

Date Plotted: 12 Nov 2018 – 04:15PM File Name: F:\17-477 37-39 Hill Road\Drgs\Civil\Final\1000_Masterplanning\DAC1073.dwg

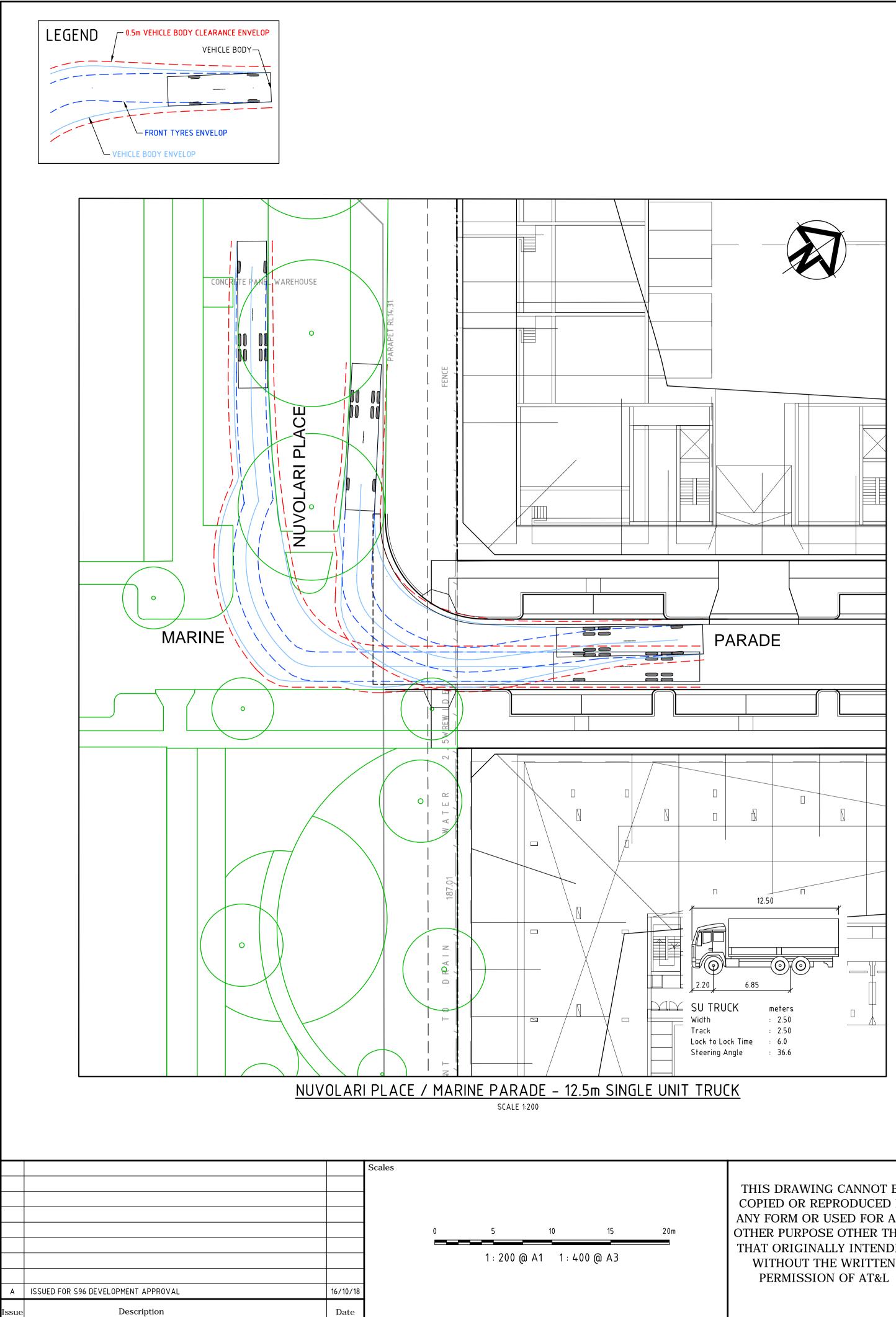


100mm on Original



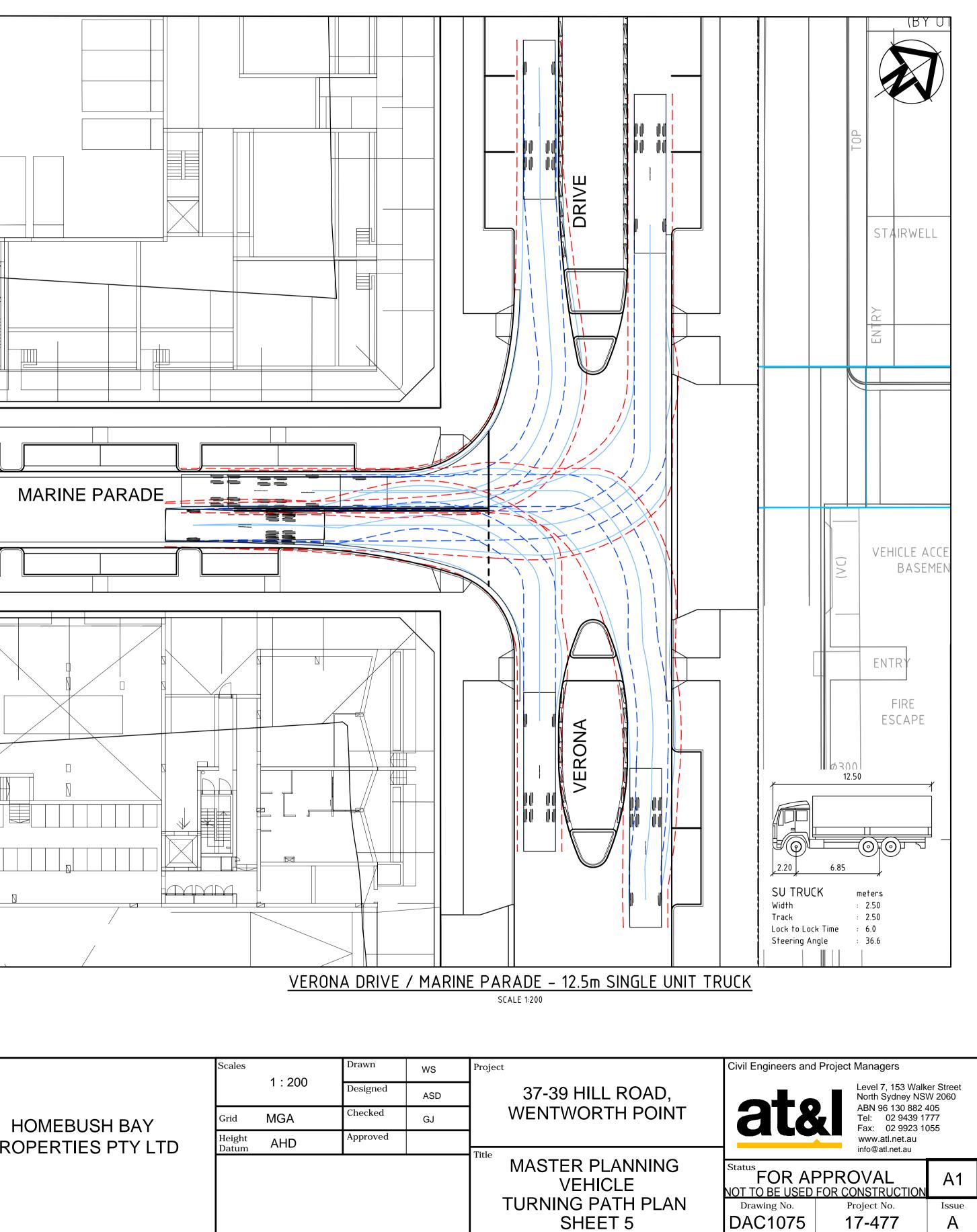
		Client	Scales	4 000	Drawn	WS	Project
COPIED OR REPRODUCT ANY FORM OR USED FOR OTHER PURPOSE OTHER	THIS DRAWING CANNOT BE			1 : 200	Designed	ASD	
	ANY FORM OR USED FOR ANY		Grid	MGA	Checked	GJ	
	OTHER PURPOSE OTHER THAN THAT ORIGINALLY INTENDED		Height Datum	AHD	Approved		77:41
	WITHOUT THE WRITTEN PERMISSION OF AT&L	IOUT THE WRITTEN			-		Title
							Dai

Date Plotted: 12 Nov 2018 – 04:15PM File Name: F:\17–477 37–39 Hill Road\Drgs\Civil\Final\1000_Masterplanning\DAC1074.dwg

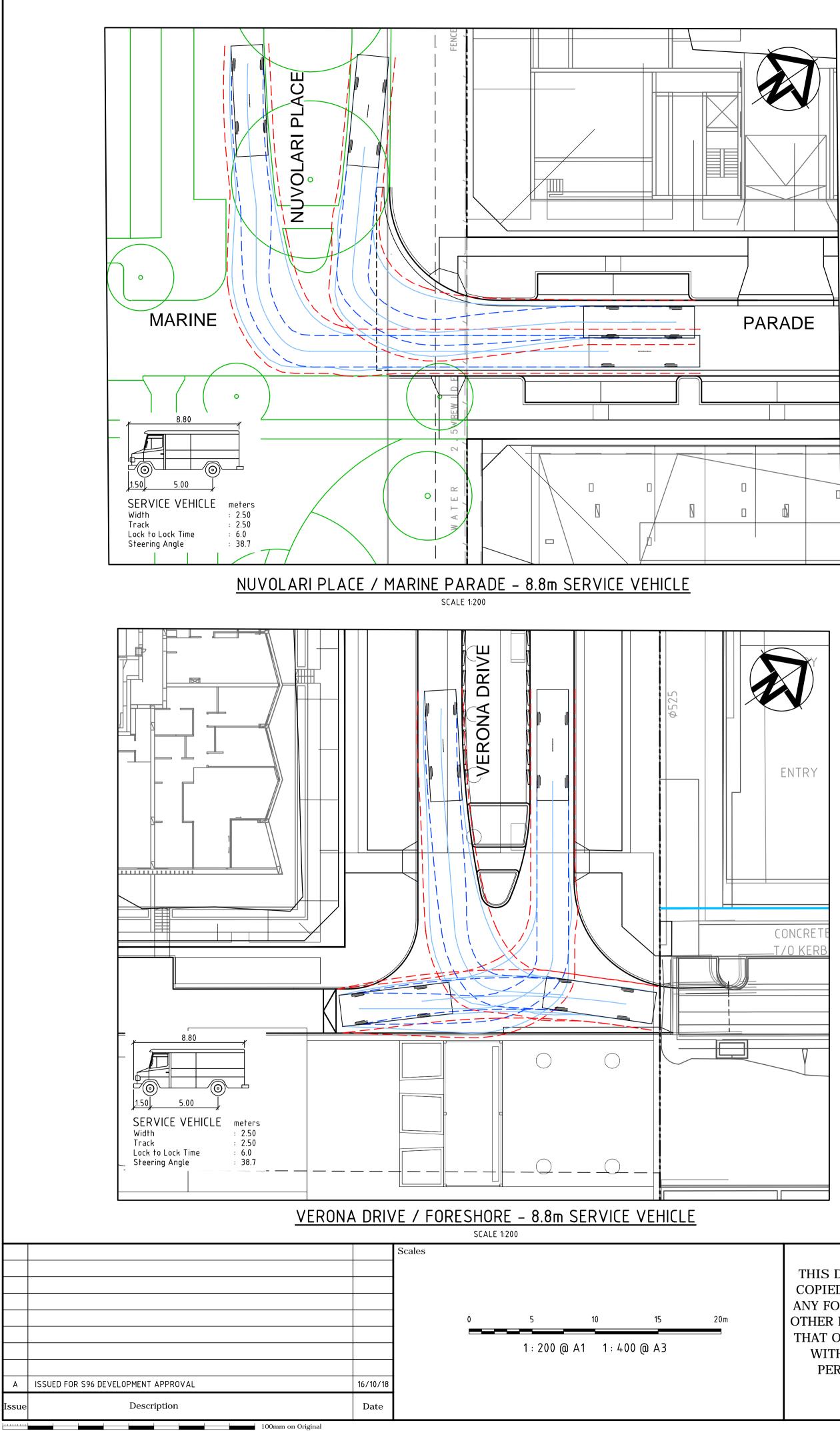


100mm on Original

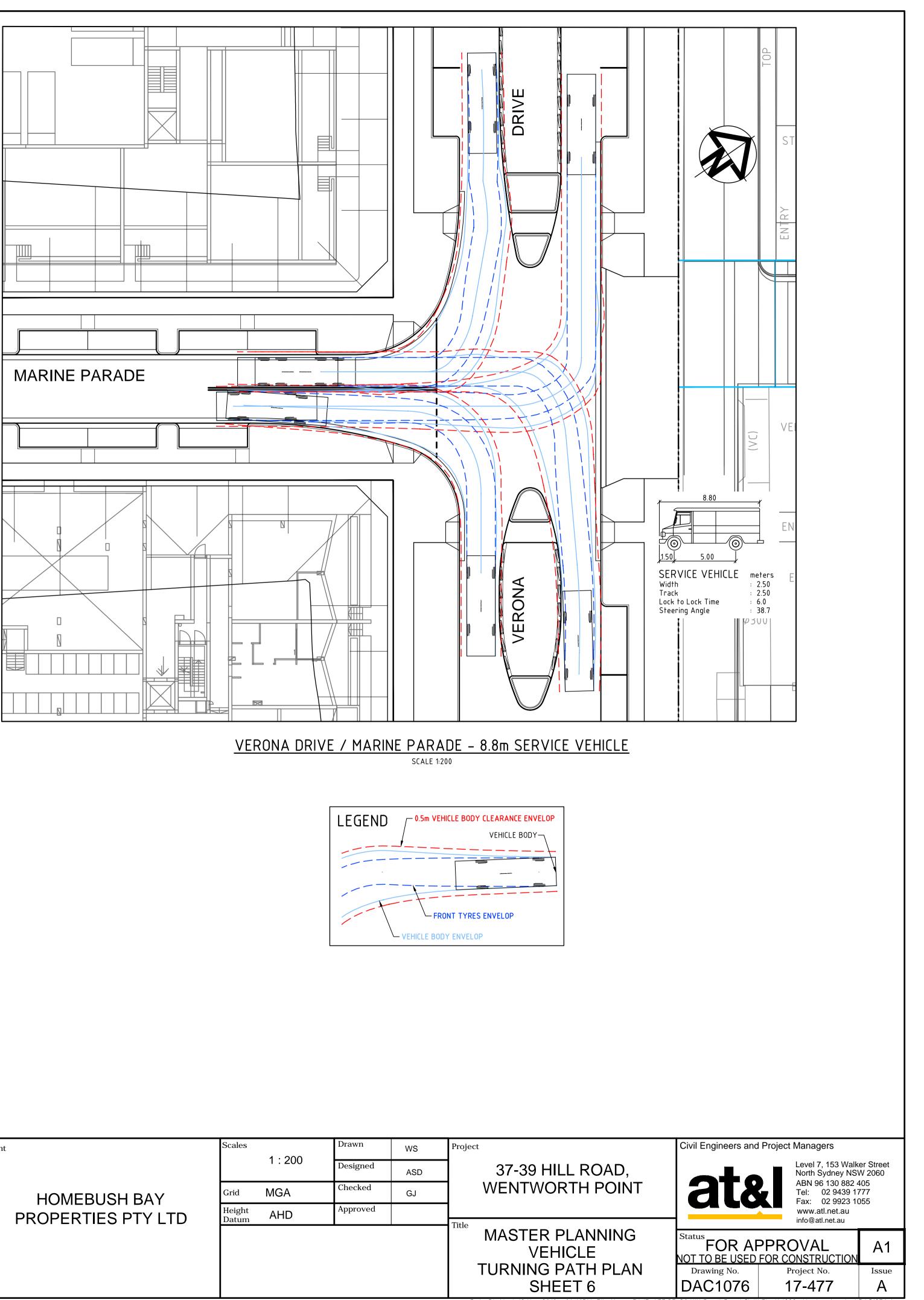
		Client	Scales		Drawn	WS	Proj
	THIS DRAWING CANNOT BE COPIED OR REPRODUCED IN	HOMEBUSH BAY PROPERTIES PTY LTD		1 : 200	Designed	ASD	-
	ANY FORM OR USED FOR ANY OTHER PURPOSE OTHER THAN THAT ORIGINALLY INTENDED WITHOUT THE WRITTEN PERMISSION OF AT&L		Grid	MGA	Checked	GJ	1
			Height Datum	AHD	Approved		Title
							- 1106



Date Plotted: 12 Nov 2018 – 04:15PM File Name: F:\17-477 37-39 Hill Road\Drgs\Civil\Final\1000_Masterplanning\DAC1075.dwg



THIS DRAWING CANNOT BE COPIED OR REPRODUCED IN ANY FORM OR USED FOR ANY OTHER PURPOSE OTHER THAN THAT ORIGINALLY INTENDED WITHOUT THE WRITTEN PERMISSION OF AT&L Client Client Scales 1 : 200 Drawn WS Pr Grid MGA Checked GJ GI Height AHD Approved Ti



Date Plotted: 12 Nov 2018 – 04:16PM File Name: F:\17-477 37-39 Hill Road\Drgs\Civil\Final\1000_Masterplanning\DAC1076.dwg